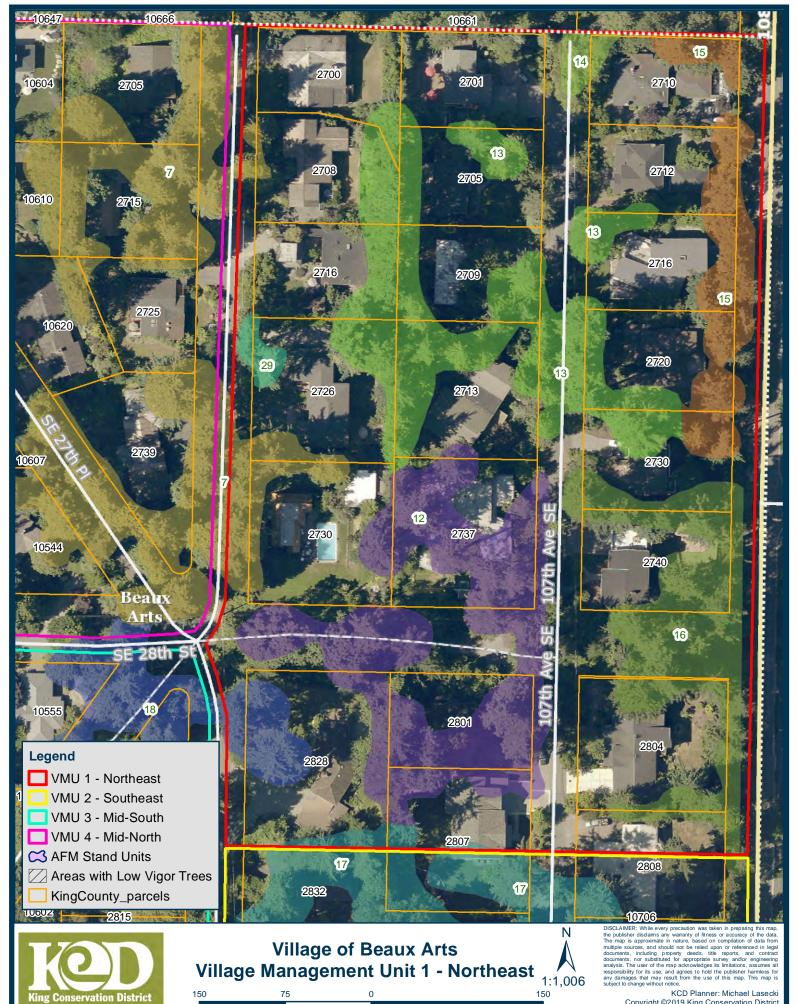
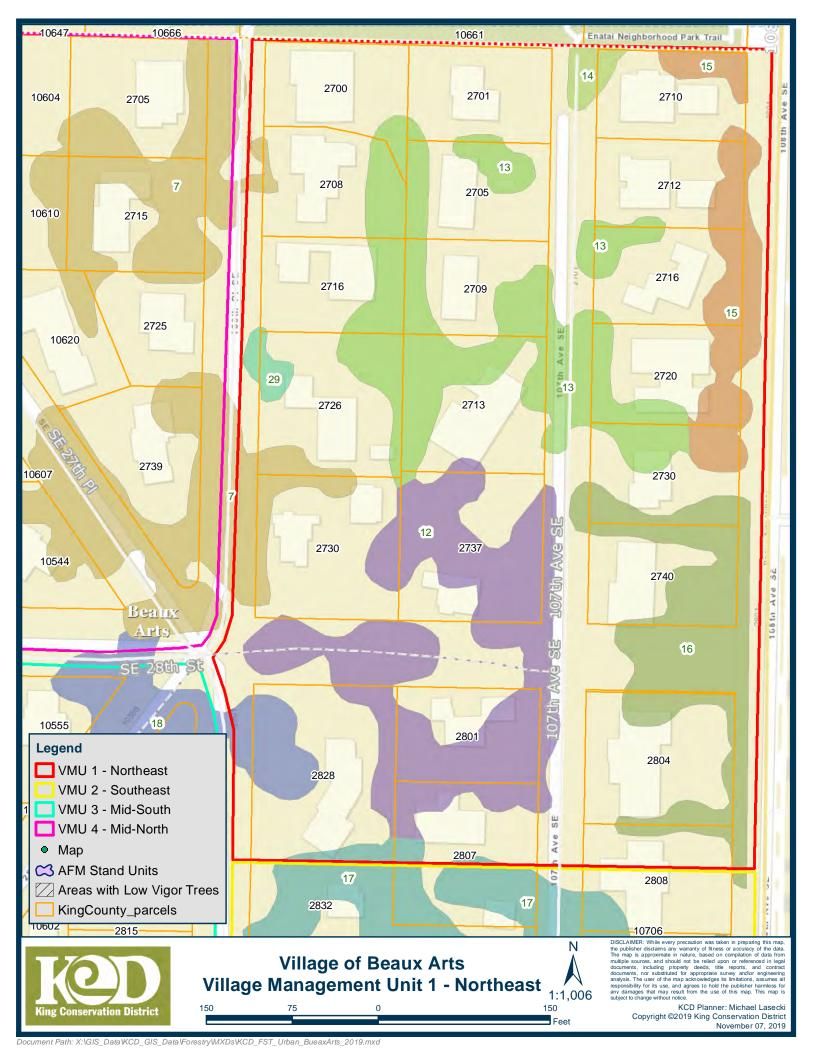
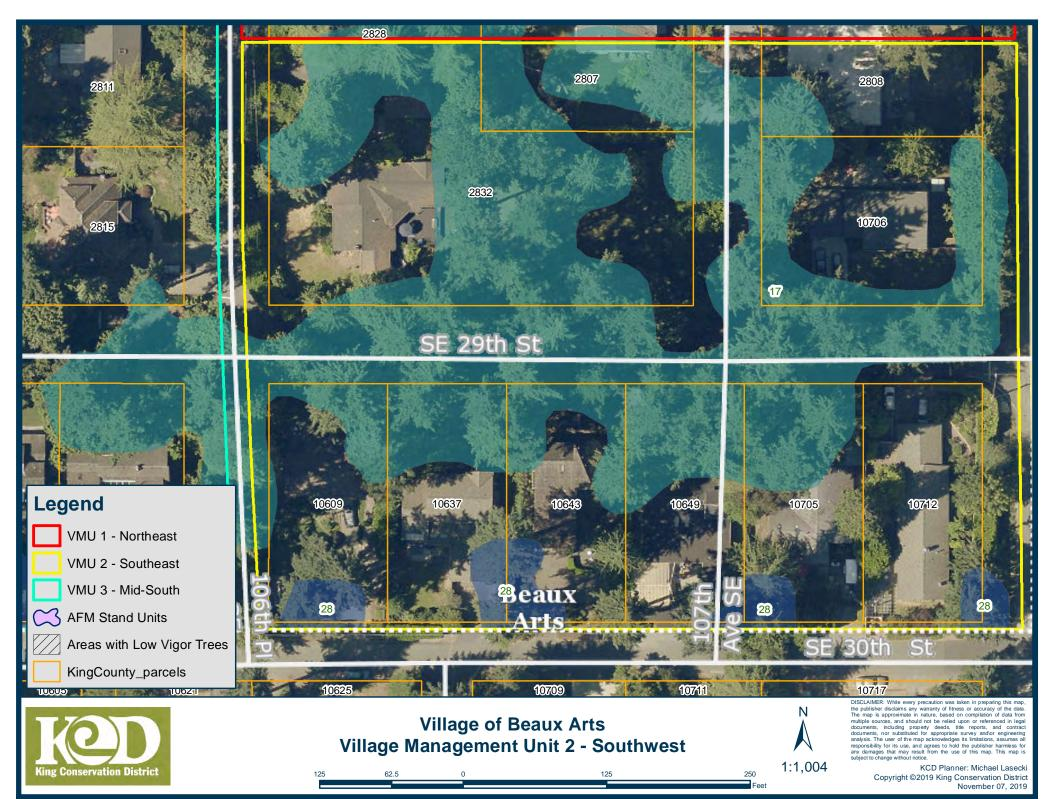
- -VMU 1 Northeast 2017 Aerial Image Map
- -VMU 1 Northeast Map
- -VMU 2 Southwest 2017 Aerial Image Map
- -VMU 2 Southwest Map
- -VMU 3 Mid-South 2017 Aerial Image Map
- -VMU 3 Mid-South Map
- -VMU 4 Mid-North 2017 Aerial Image Map
- -VMU 4 Mid-North Map
- -VMU 5 Northwest 2017 Aerial Image Map
- -VMU 5 Northwest Map
- -VMU 6 Southwest 2017 Aerial Image Map
- -VMU 6 Southwest Map
- -VMU 7 WABA 2017 Aerial Image Map
- -VMU 7 WABA Map



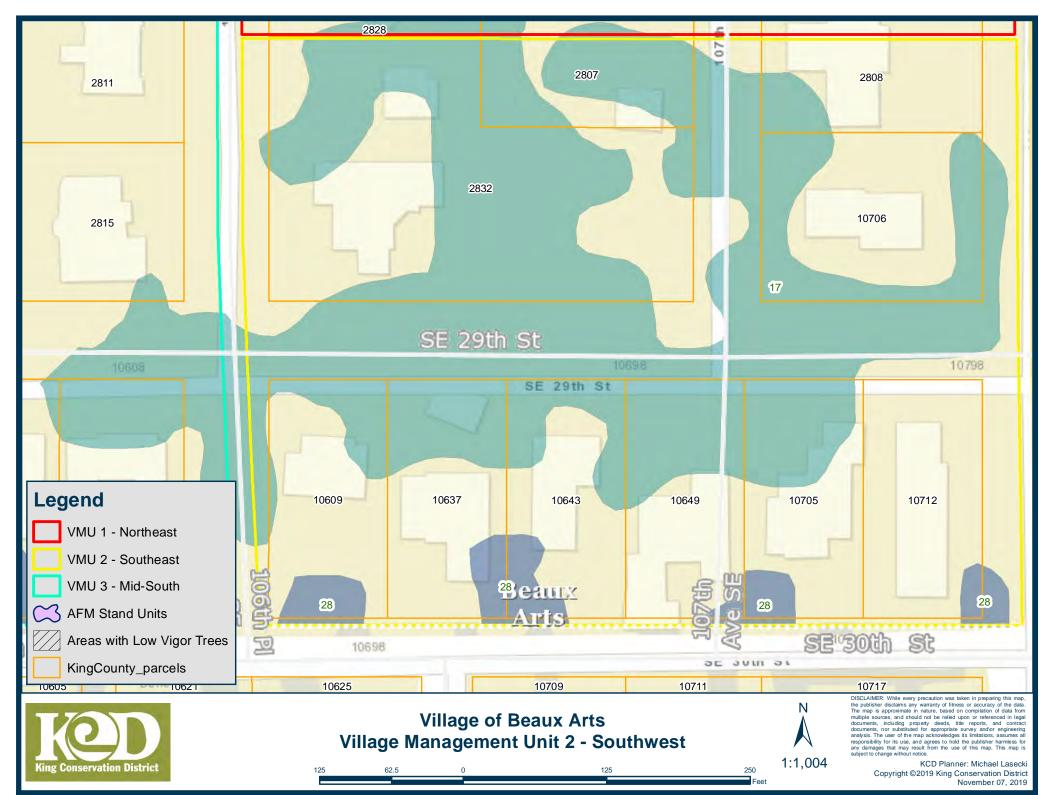
Document Path: X:\GIS_Data\KCD_GIS_Data\Forestry\MXDs\KCD_FST_Urban_BueaxArts_2019.mxd

Copyright ©2019 King Conservation District November 07, 2019





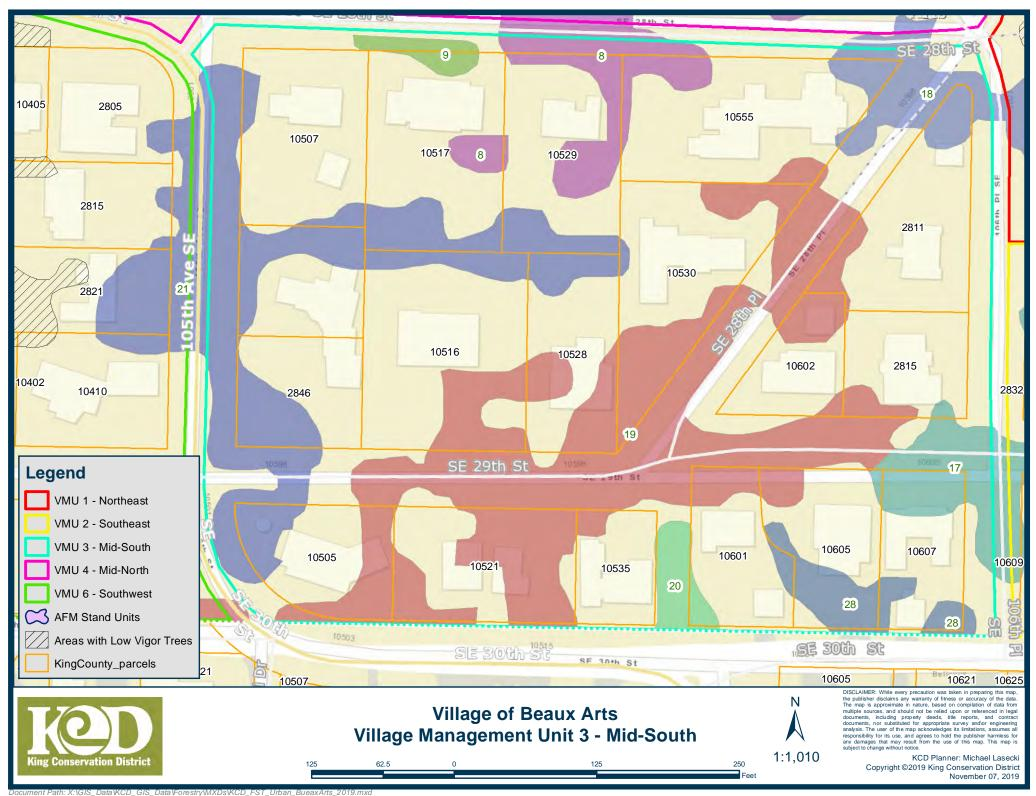
Document Path

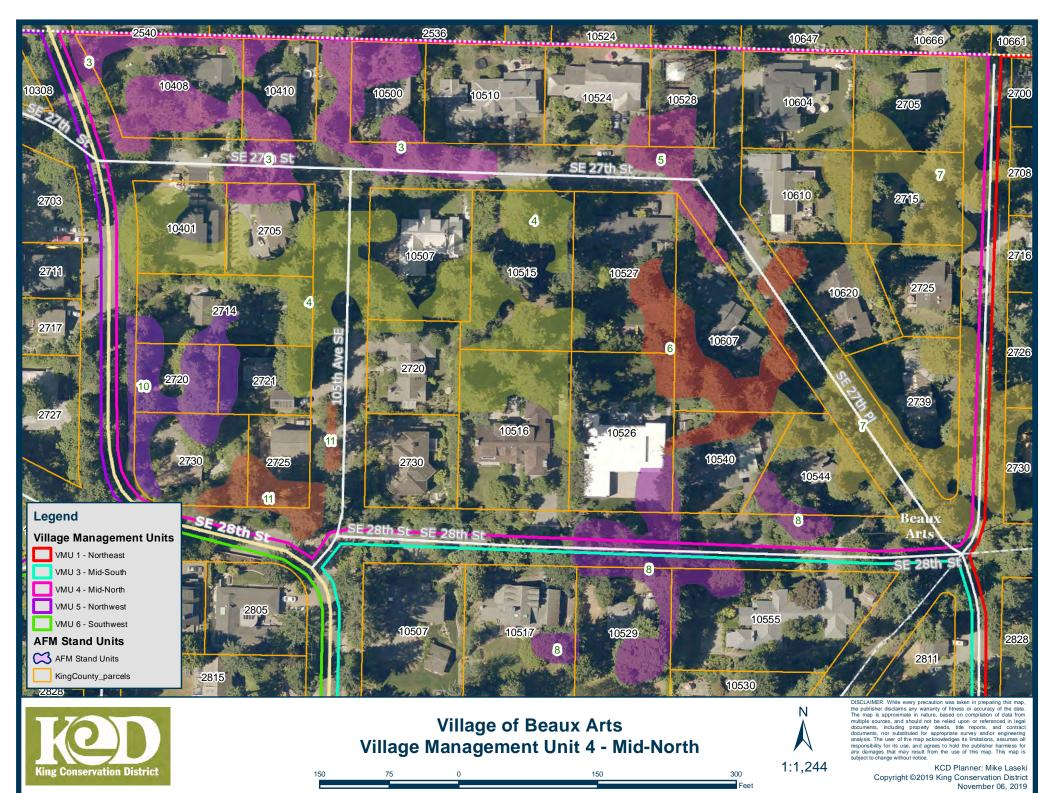




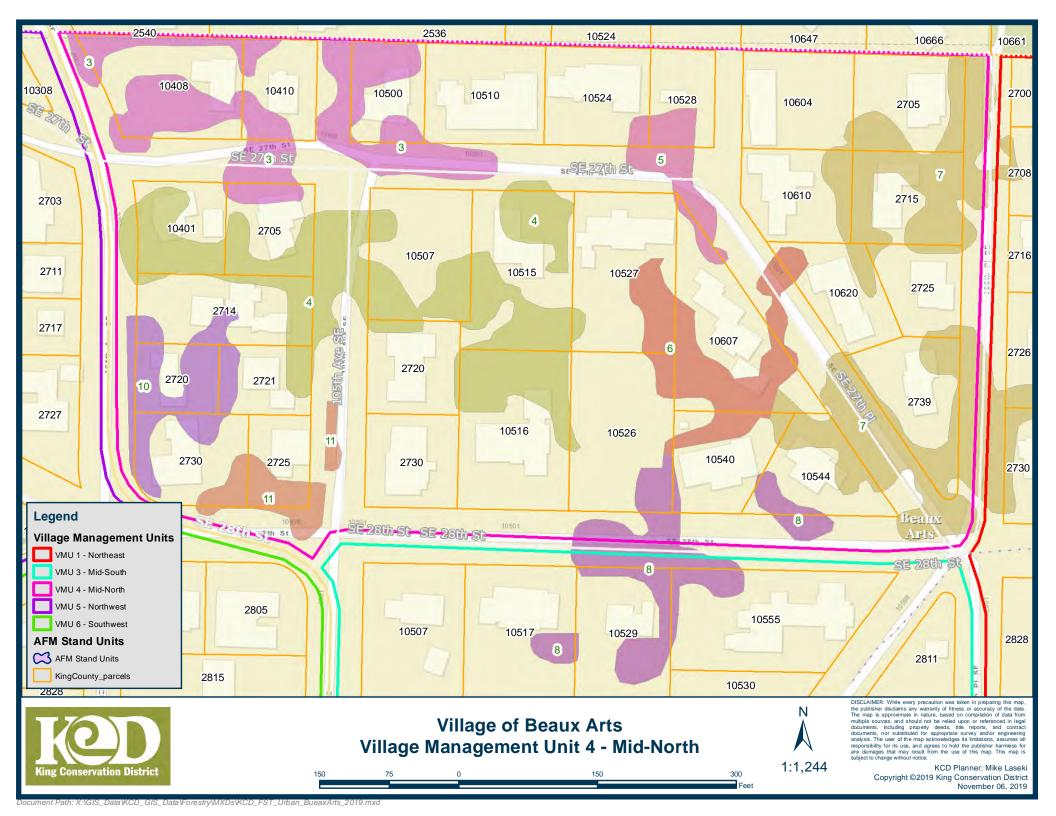
KCD Planner: Michael Lasecki Copyright ©2019 King Conservation District November 07, 2019

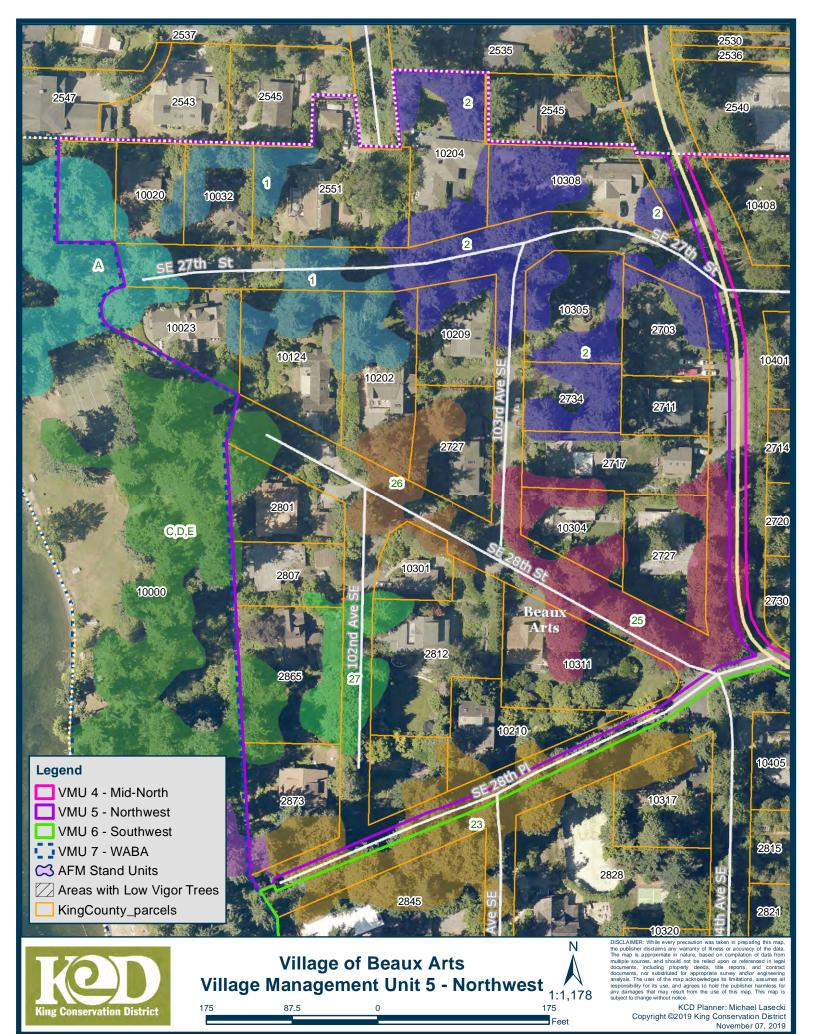
- -VMU 1 Northeast 2017 Aerial Image Map
- -VMU 1 Northeast Map
- -VMU 2 Southwest 2017 Aerial Image Map
- -VMU 2 Southwest Map
- -VMU 3 Mid-South 2017 Aerial Image Map
- -VMU 3 Mid-South Map
- -VMU 4 Mid-North 2017 Aerial Image Map
- -VMU 4 Mid-North Map
- -VMU 5 Northwest 2017 Aerial Image Map
- -VMU 5 Northwest Map
- -VMU 6 Southwest 2017 Aerial Image Map
- -VMU 6 Southwest Map
- -VMU 7 WABA 2017 Aerial Image Map
- -VMU 7 WABA Map

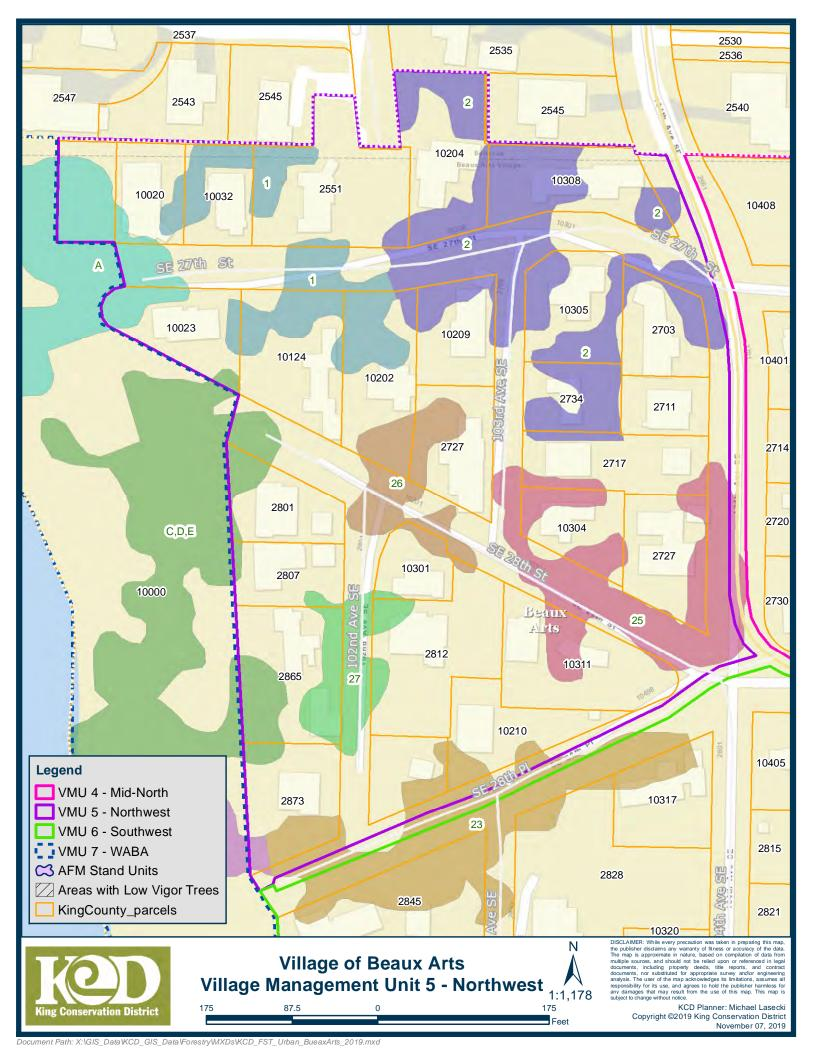


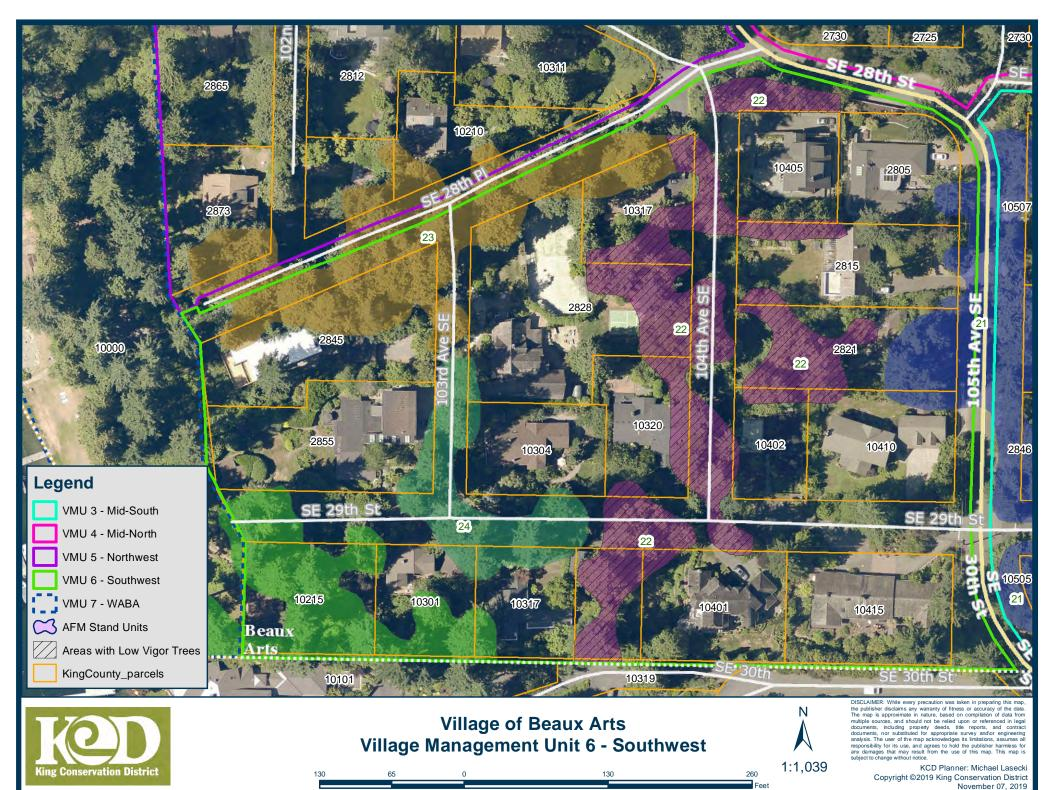


Document Path: X:\GIS_Data\KCD_GIS_Data\Forestry\MXDs\KCD_FST_Urban_BueaxArts_2019.mxd

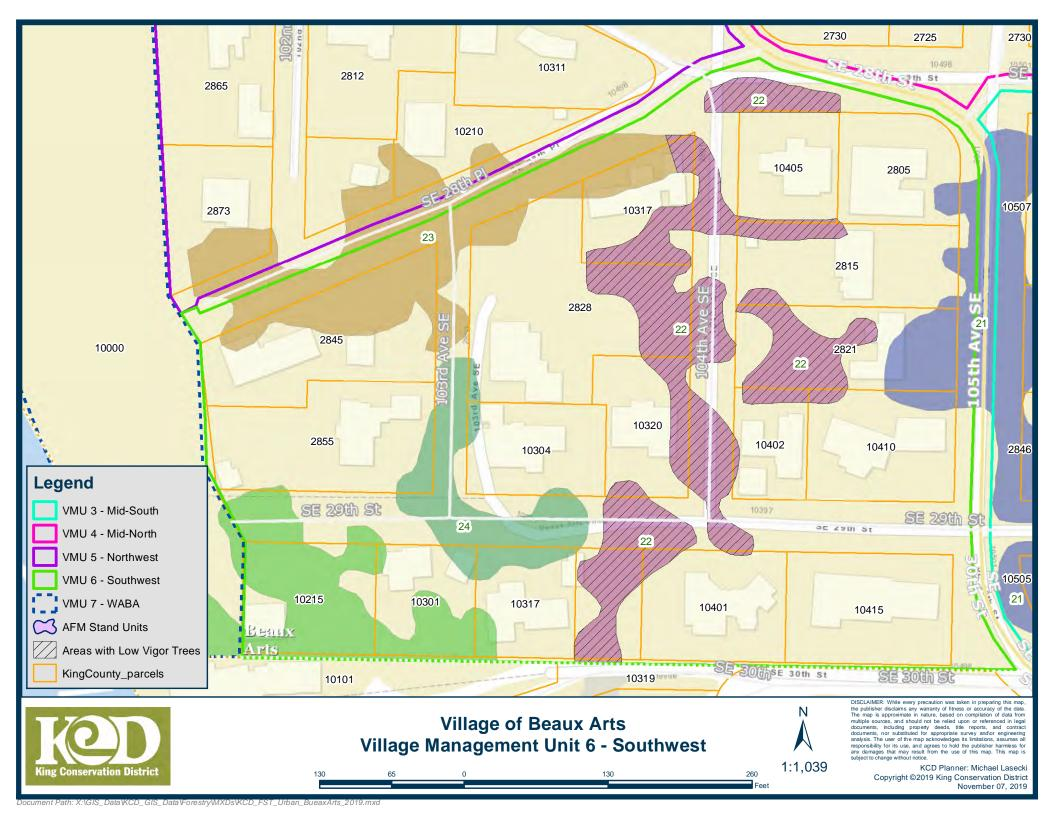


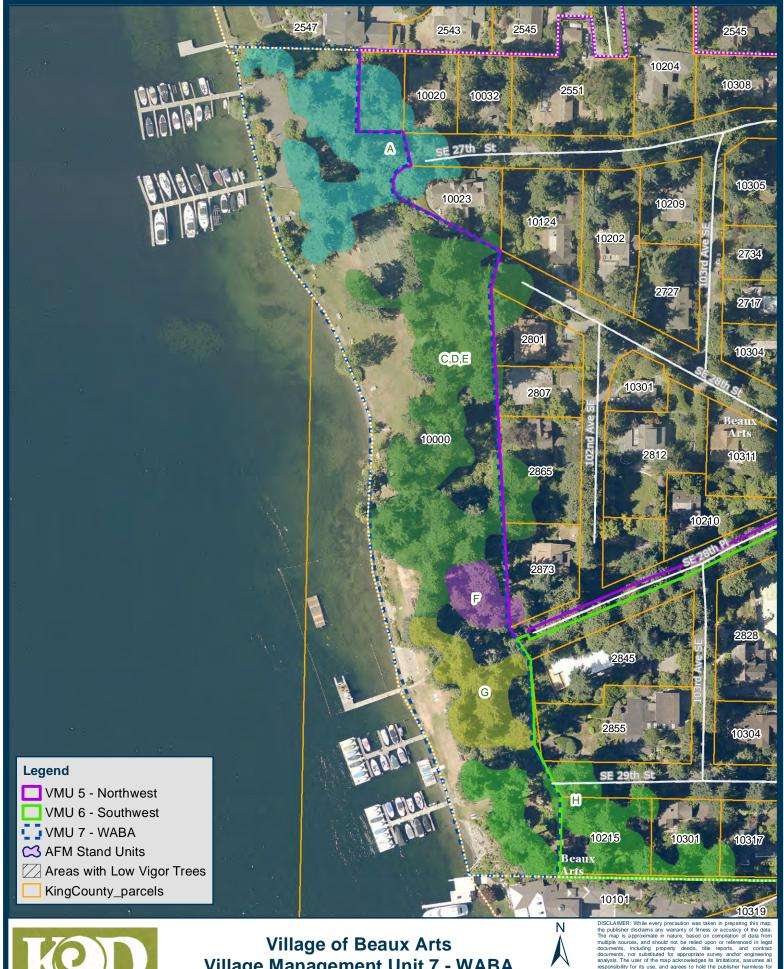












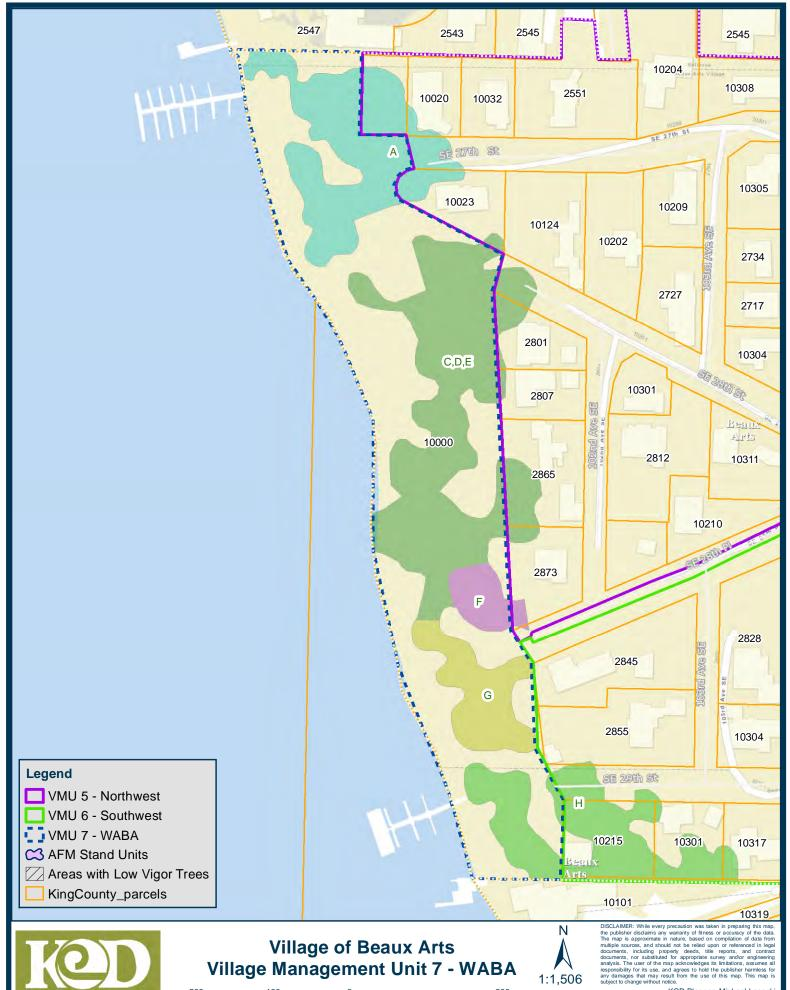


Village Management Unit 7 - WABA





KCD Planner: Michael Lasecki Copyright ©2019 King Conservation District November 07, 2019







KCD Planner: Michael Lasecki Copyright ©2019 King Conservation District November 07, 2019